FEDERAL PROJECT NO. X111271 M230 COUNTY DISTRICT TOWNSHIP BOROUGH PLAN PREPARATION COLLIER ALLEGHENY STU BRIAN S. LONG. P.E. SAI CONSULTING ENGINEERS ROBINSON CONSULTANT DESIGN PROJECT MANAGER -11-0 ROBERT COLLINS, P.E. PENNDOT DESIGN PROJECT MANAGER WBS ELEMENT COUNTY OF ALLEGHENY SPUR PHA SECTION ORG. MEGHAN SEXTON, P.E. ALLEGHENY COUNTY PROJECT MANAGER 0 9 6 2 3 4 0 6 0 0 0 1 1 1 1 0 3 4 5 COMMONWEALTH OF PENNSYLVANIA COUNTY OF DAUPHIN BEFORE ME, A NOTARY PUBLIC, PERSONALLY CAME KNOWN TO ME OR SATISFACTORILY PROVEN TO BE THE DEPARTMENT OF PUBLIC WORKS VERTICAL PERSON WHO HAS BEEN AUTHORIZED BY WRITTEN DELEGATION TO AFFIX THE FACSIMILE SIGNATURE OF DESIGN DESIGNATION TRANSPORTATION, ON PLANS AUTHORIZING ACQUISITION DRAWINGS AUTHORIZING ACQUISITION OF RIGHT-OF-WAY BY THE DEPARTMENT OF HIGHWAY CLASSIFICATION - URBAN MINOR ARTERIAL TRANSPORTATION, AND AS SUCH AUTHORIZED OF RIGHT-OF-WAY REPRESENTATIVE ACKNOWLEDGED THE WITHIN PLAN, ROADWAY TYPOLOGY - COMMUNITY ARTERIAL-SUBURBAN CORRIDOR COMPRISING __ SHEETS , TO BE AN OFFICIAL PLAN OF DESIGN SPEED - 35 MPH FOR THE DEPARTMENT OF TRANSPORTATION AND DESIRED - 24' TO 52' PAVEMENT WIDTH THAT THE SAME BE RECORDED AS SUCH. SHOULDER WIDTH - N/A CAMPBELLS RUN ROAD, COUNTY ROUTE 6072 WITNESS MY HAND AND NOTARIAL SEAL TRAFFIC DATA ALLEGHENY COUNTY CURRENT YEAR ADT - 12,922 (2019) DESIGN YEAR ADT - 15.867 (2040) FROM STA 277+14.00 TO STA 353+78.00 LENGTH 7,664.00 FT. 1.451 MI. - 1,587 ALSO - 55% AND IN ALLEGHENY COUNTY, BY ALLEGHENY COUNTY - 6%

ALLEGHENY COUNTY, BY ALLEGHENY COUNTY ON BEHALF OF COMMONWEALTH OF PENNSYLANIA

DEPARTMENT OF TRANSPORTATION

STATE ROUTE 8038 (RAMP C), SECTION A01

FROM STA 31+90.00 TO STA 36+69.64

FROM SEG. 0500 OFFSET 0000 TO SEG. 0500 OFFSET 0480 LENGTH 479.64 FT. 0.091 MI.

STATE ROUTE 3041 (BOYCE ROAD), SECTION A06

FROM STA 21+27.81 TO STA 23+25.00

FROM SEG. 0054 OFFSET 3127 TO SEG. 0054 OFFSET 3325 LENGTH 197.19 FT. 0.037 MI.

PENN CENTER BOULEVARD FROM STA 50+69.45 TO STA 51+25.00 LENGTH 55.55 FT. 0.011 MI. KEINERS LANE FROM STA 60+66.26 TO STA 63+00.00 LENGTH 233.74 FT. 0.044 MI.

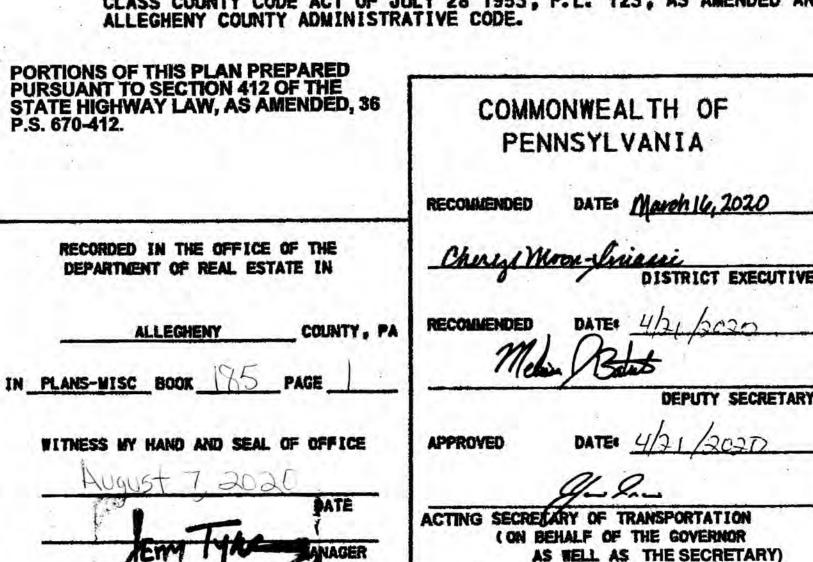
TOTAL LENGTH 8,849.57 FT. 1.676 MI. THIS PLAN PREPARED PURSUANT TO SECTIONS 2003(a) AND 2002(d)(6) AND (7) OF THE ADMINISTRATIVE CODE, AS AMENDED,
71 P.S. SECTIONS 513(a) AND 512(d)(6) AND (7), SECTION 302(b)(3) OF THE EMINENT DOMAIN CODE, 26 Pd. C.S., SECTION 302(b)(3),
AND APPROPRIATE MUNICIPALITY FOR THE PURPOSE OF AUTHORIZING AND APPROVING THE LOCAL MUNICIPALITY TO ACQUIRE RIGHT-OF-WAY FOR
STATE HIGHWAY PURPOSES ON BEHALF OF THE COMMONWEALTH OF PENNSYLVANIA, DEPARTMENT OF TRANSPORTATION, AND PURSUANT TO SECOND
CLASS COUNTY CODE ACT OF JULY 28 1953, P.L. 723, AS AMENDED AND PURSUANT TO THE ALLEGHENY COUNTY HOME RULE CHARTER LAW AND

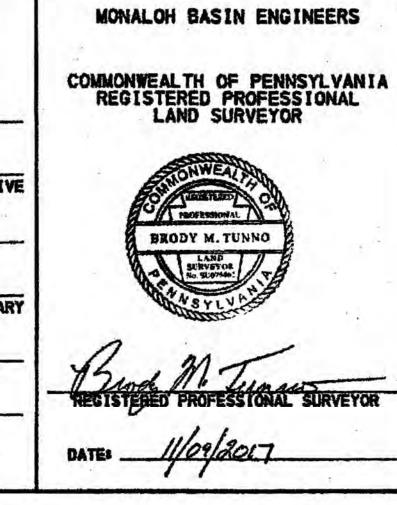
學

SIGNATURE	
ACKNO COUMONWEALTH OF PENNSY COUNTY OF ALLEGHENY	WLEDGEMENT
A NOTARY PUBLIC, THE PERSONALLY APPEARED V TO ME (OR SATISFACTOR	UNDERSIGNED OFFICER, VILLIAM D. MOKAIN, KNOWN RILY PROVEND TO BE THE
ATTACHED PLAN, COMPR	AND ACKNOWLEDGED THAT TO ACT AS COUNTY THE SAME FOR THE


MY COMMISSION EXPIRE

ROBINSON TOWNSHIP





PREPARED BY:



APPROVED BY THE COUNTY EXECUTIVE THROUGH THE MANAGER OF ALLEGHENY COUNTY, THIS PROJECT WAS AUTHORIZED FOR PROPERTY ACQUISITION BY THE ALLEGHENY COUNTY MANAGER. SIGNATURE AGENDA NO. EA 7126-17 DEPUTY DIRECTOR ENGINEERING

ON BEHALF OF

ROBINSON TOWNSHIP

PARKWAY VIEW DRIVE

GLASS ROAD

FROM STA 10+59.55 TO STA 12+05.00 LENGTH 145.45 FT. 0.028 MI.

FROM STA 40+61.00 TO STA 41+35.00 LENGTH 74.00 FT. 0.014 MI.

Bittsburgh, Pennsylvania

SECTION TOTAL SHEETS

88

PRG. P_C

MPMS NO. 27219

A01

A06

ACTING SECRETARY OF

CR 6072

8038

Department of Public Morks

DRAWINGS AUTHORIZING ACQUISITION OF RIGHT-OF-WAY FOR THE WIDENING

RUN ROAD

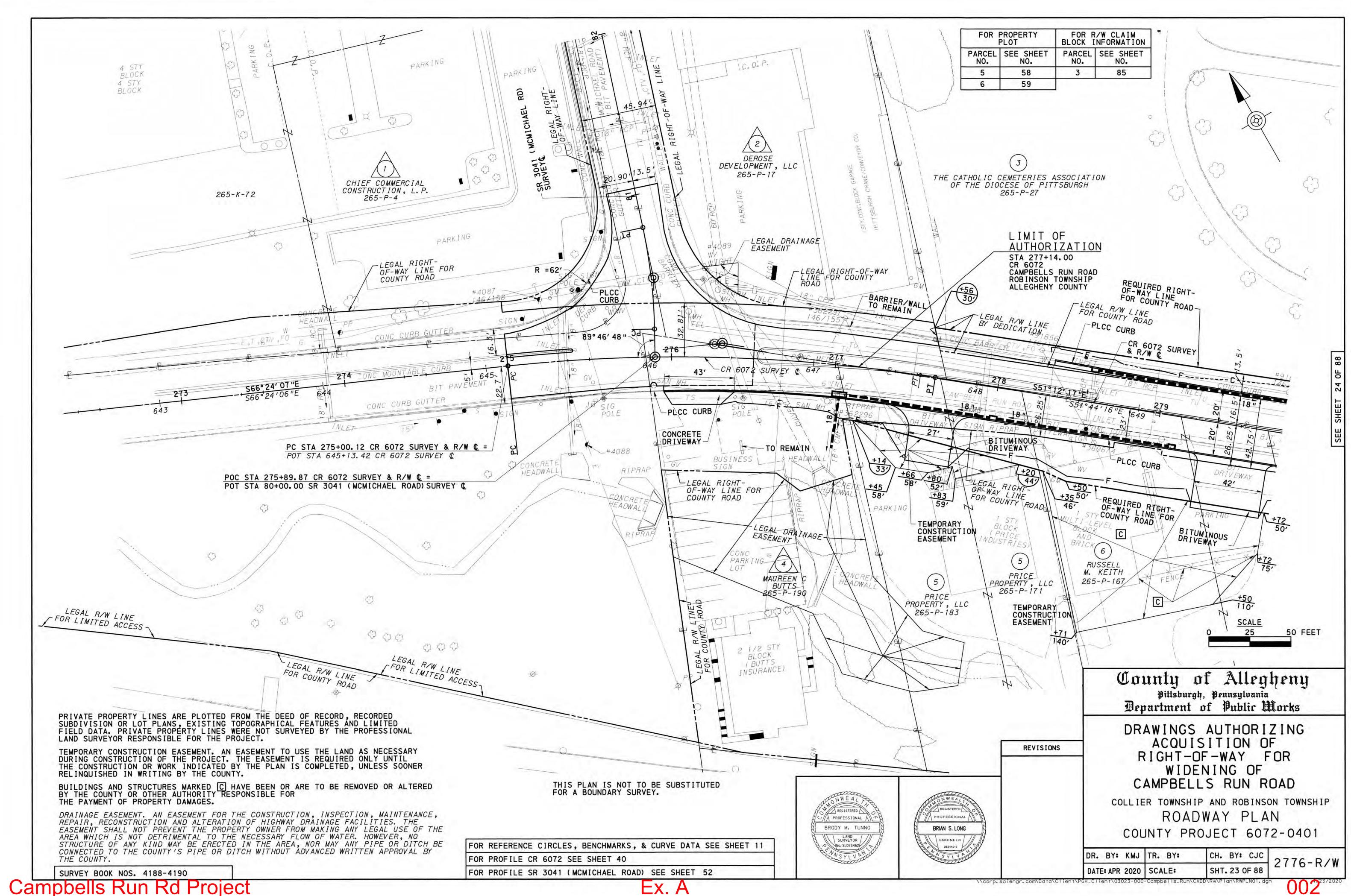
COLLIER TOWNSHIP AND ROBINSON TOWNSHIP COUNTY PROJECT NO. 6072-0401

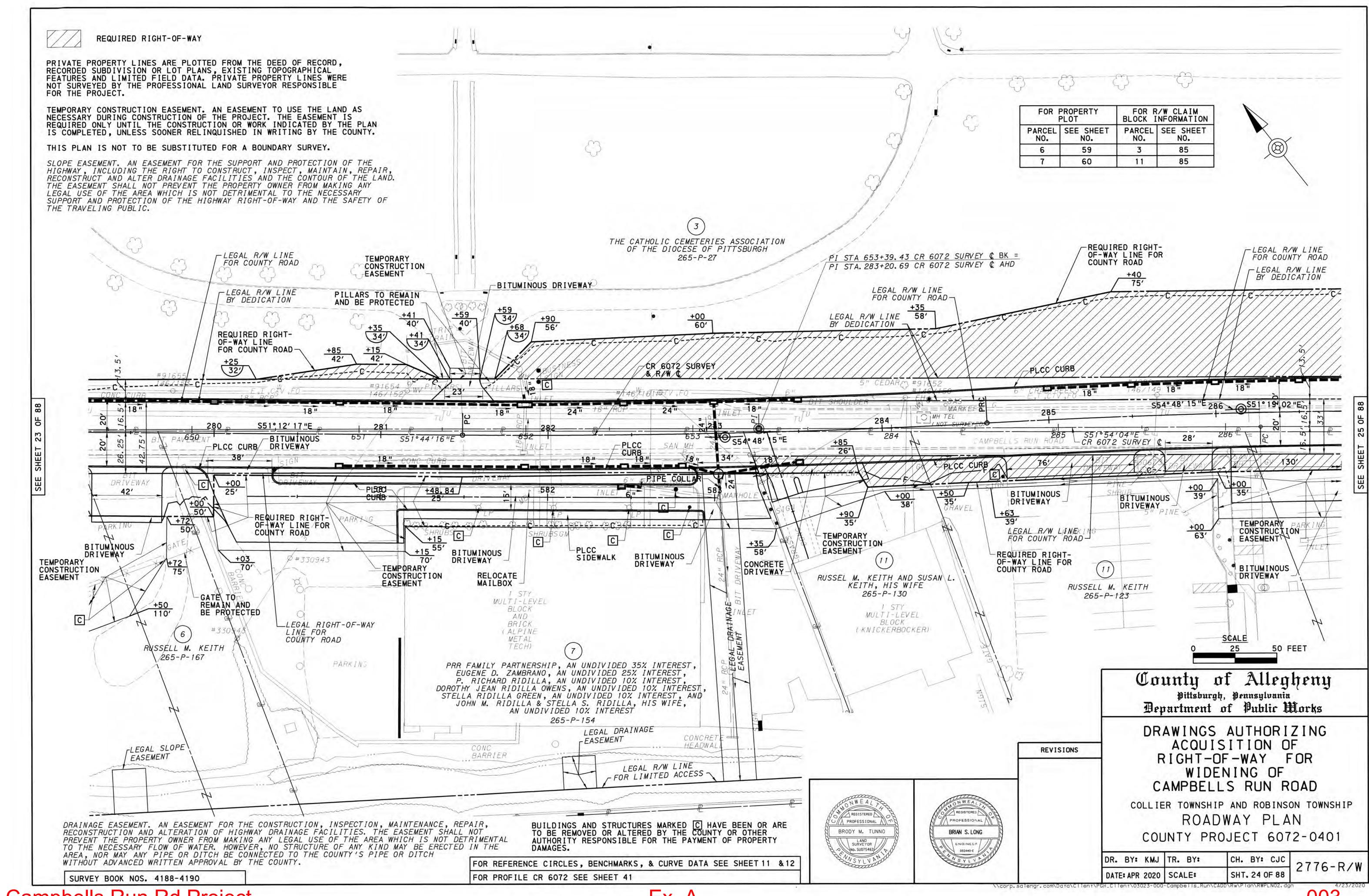
DR. BY: KMJ TR. BY: CH. BY: CJC 2776-R/W

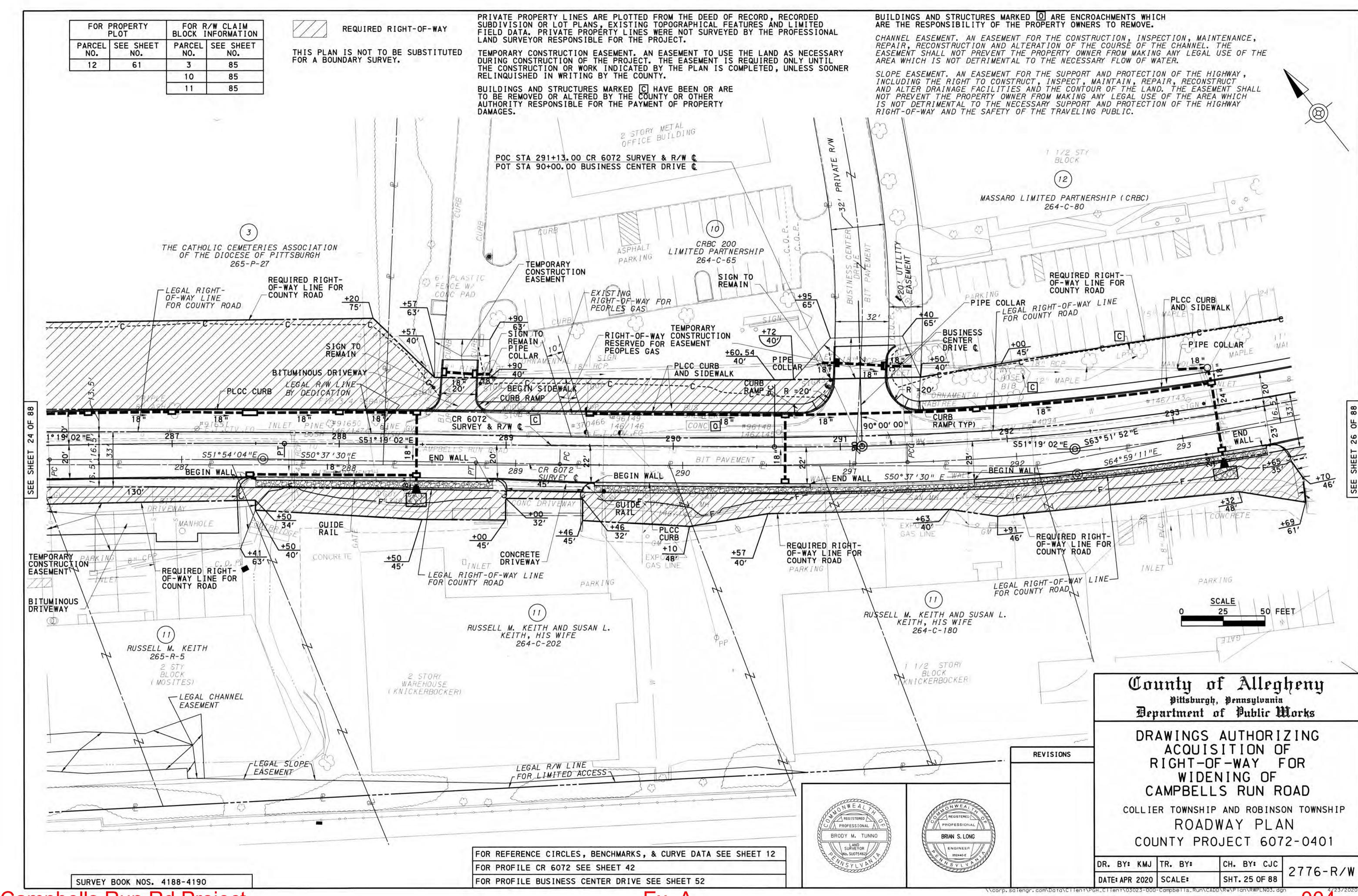
Campbells Run Rd Project

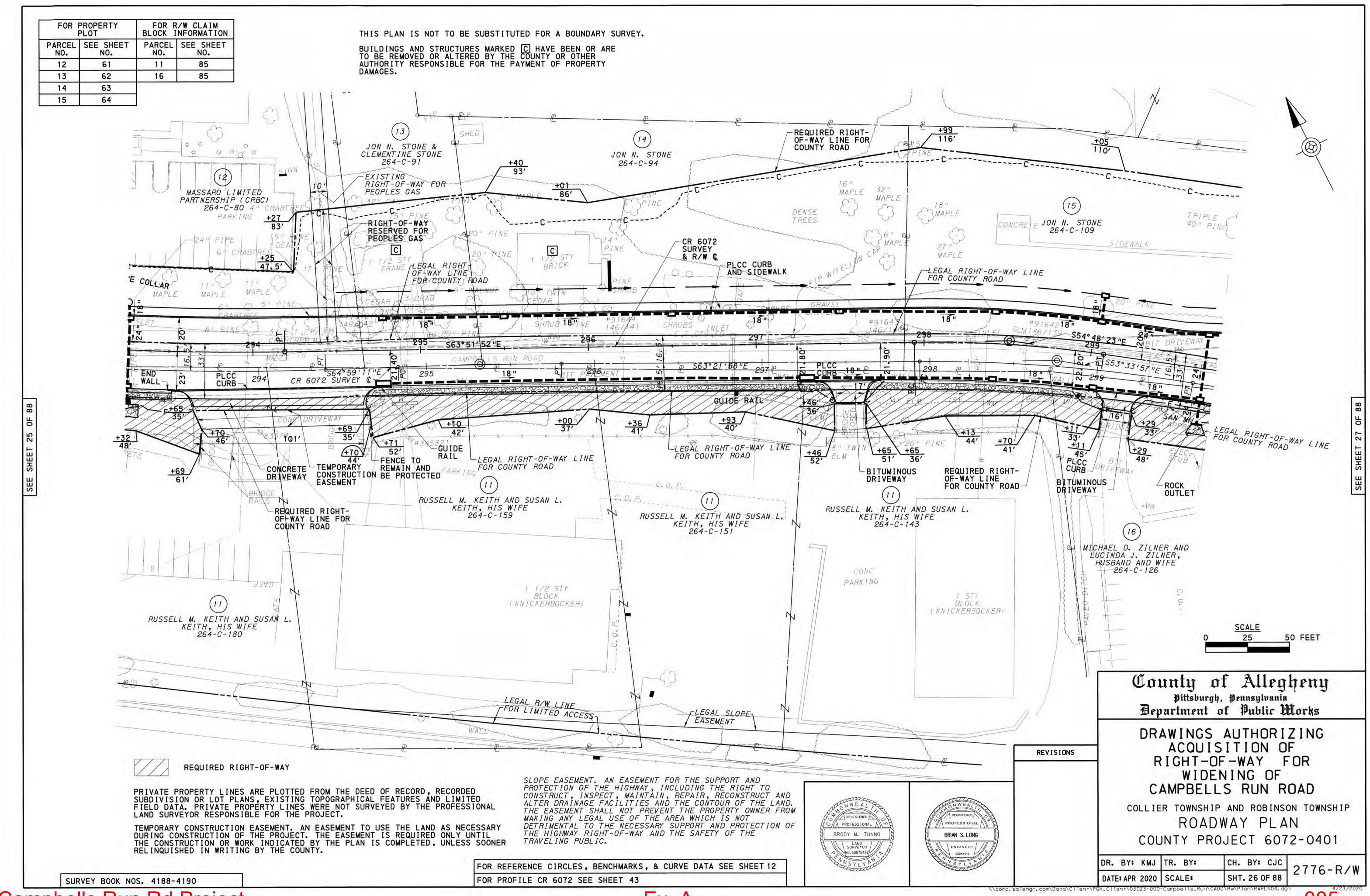
Ex. A

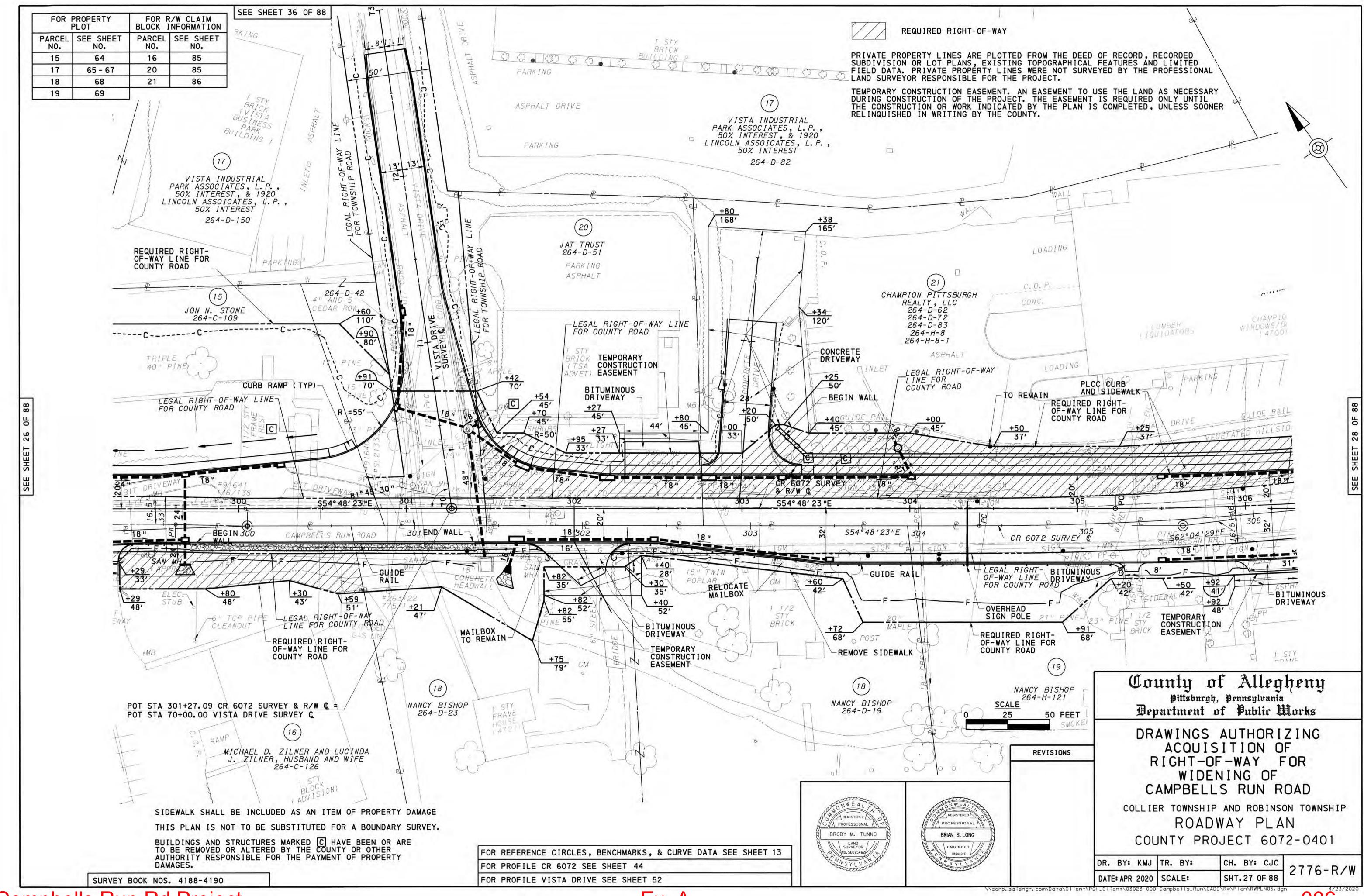
001

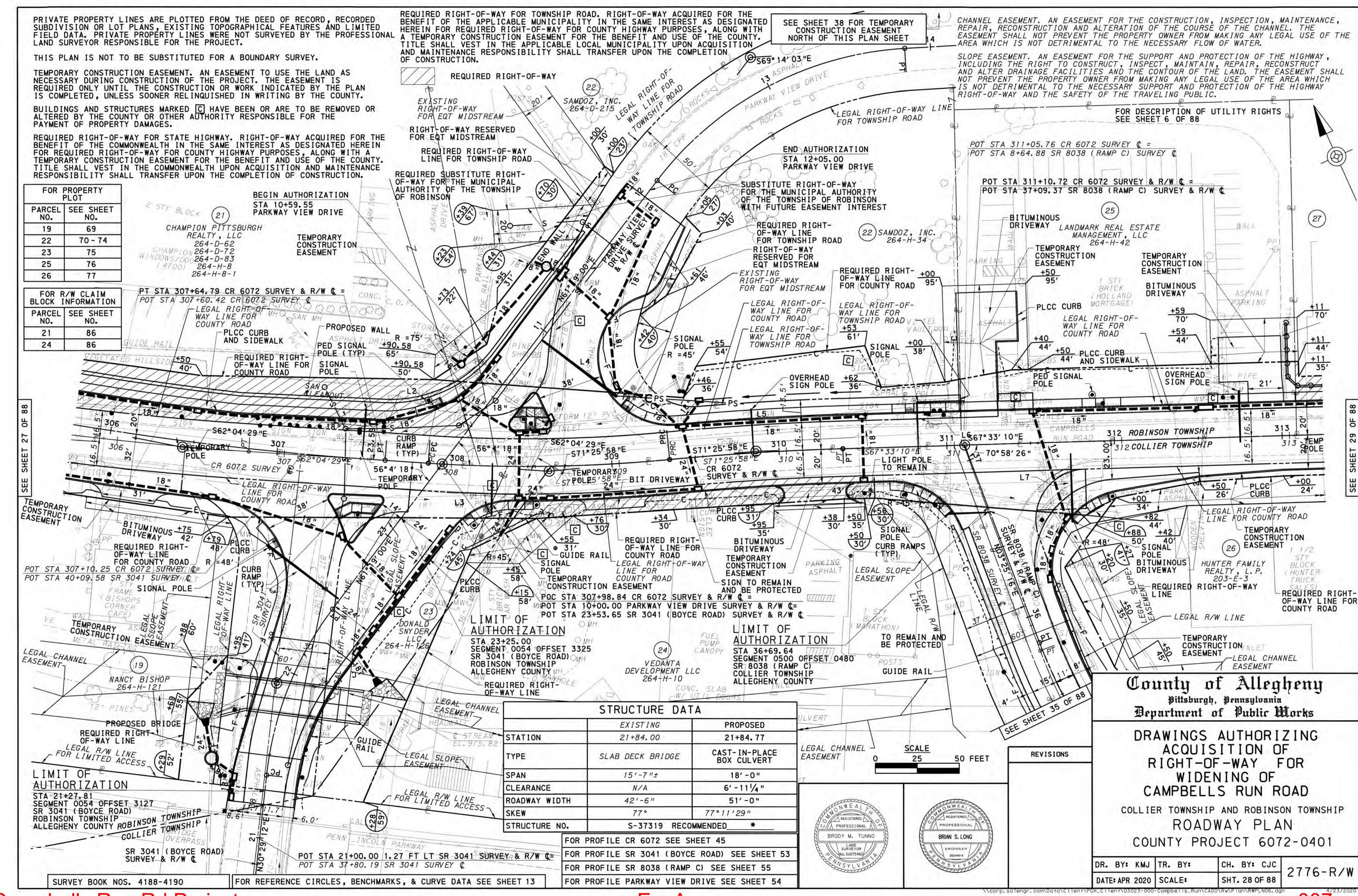


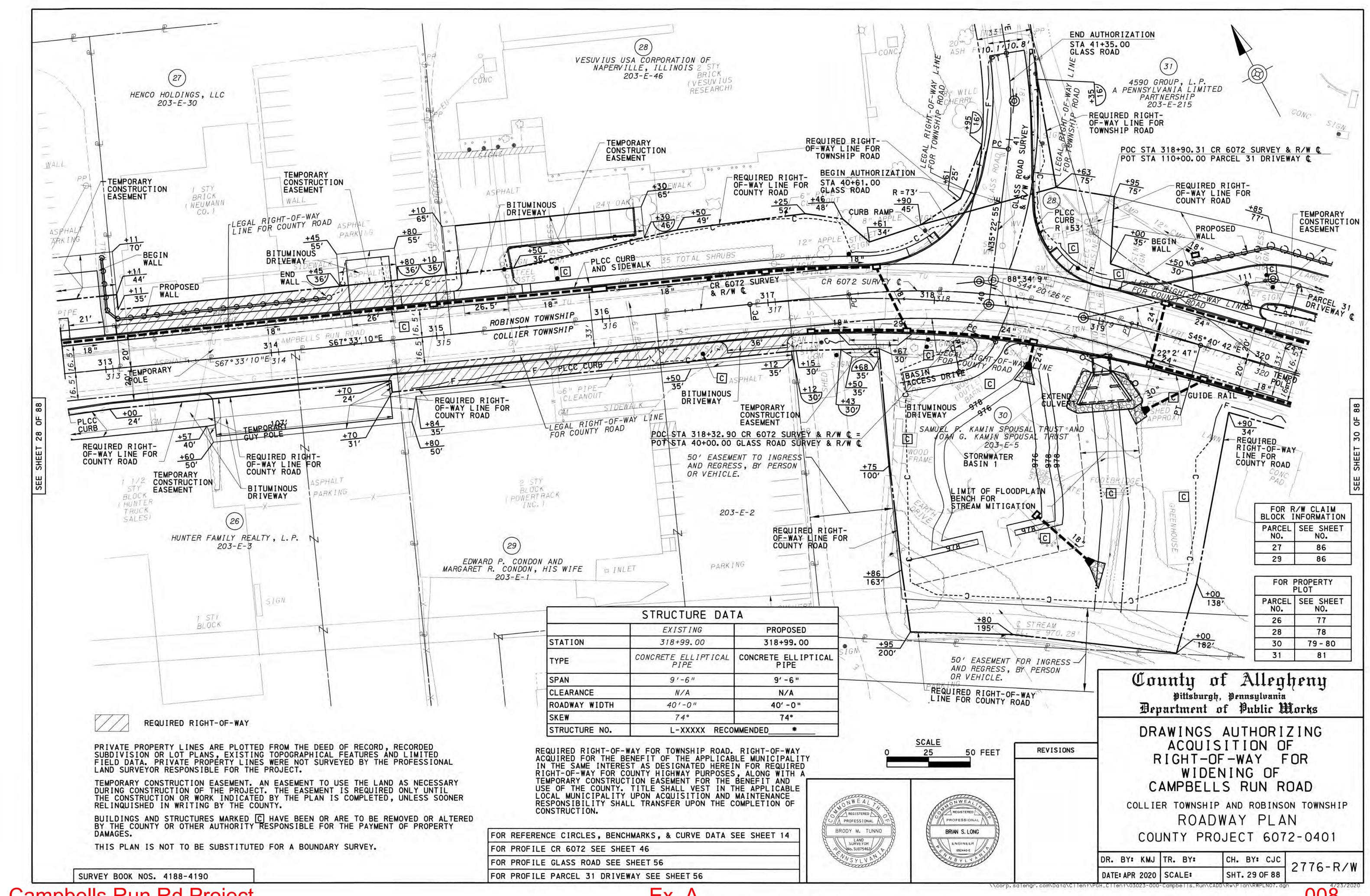


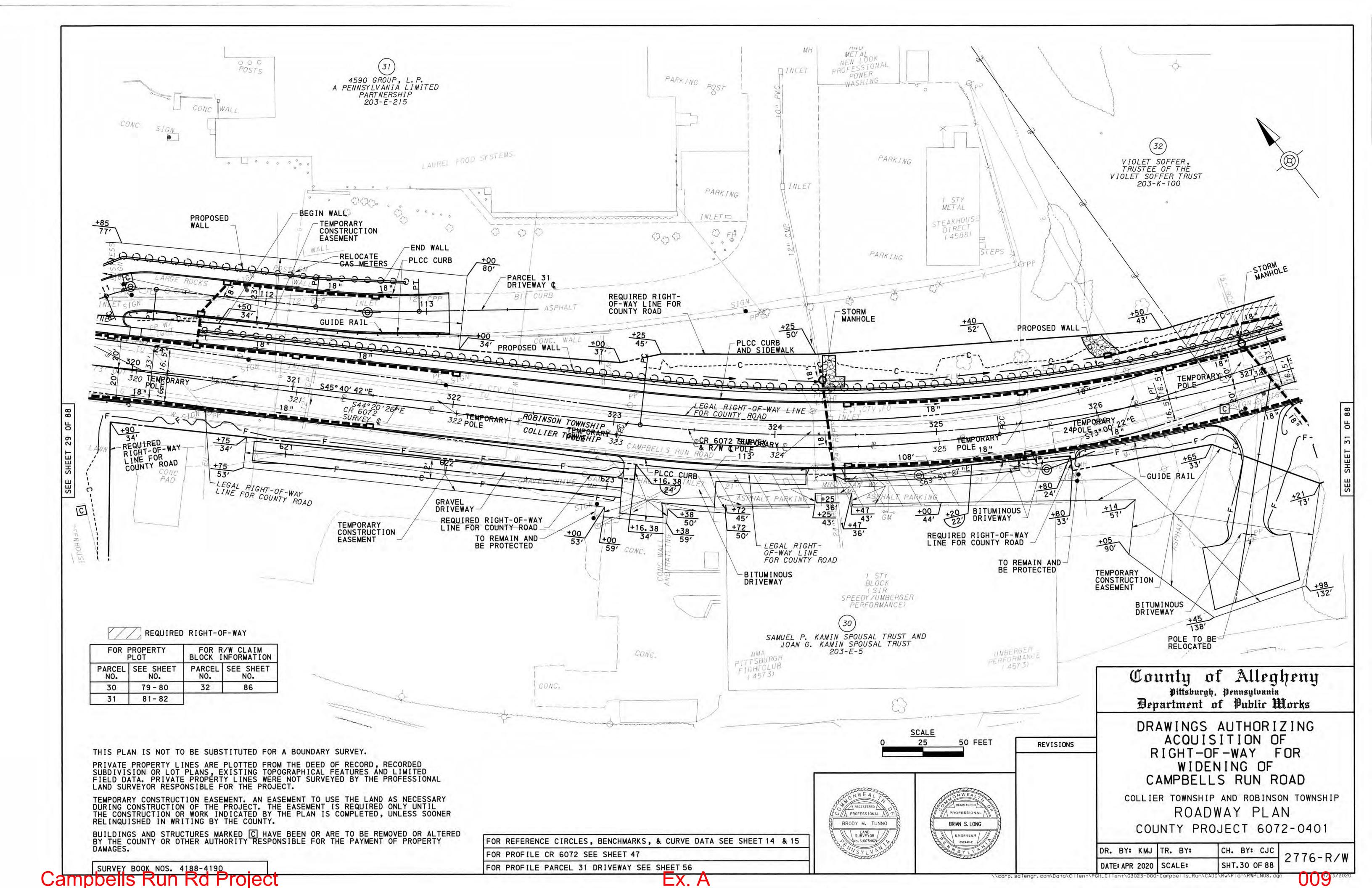


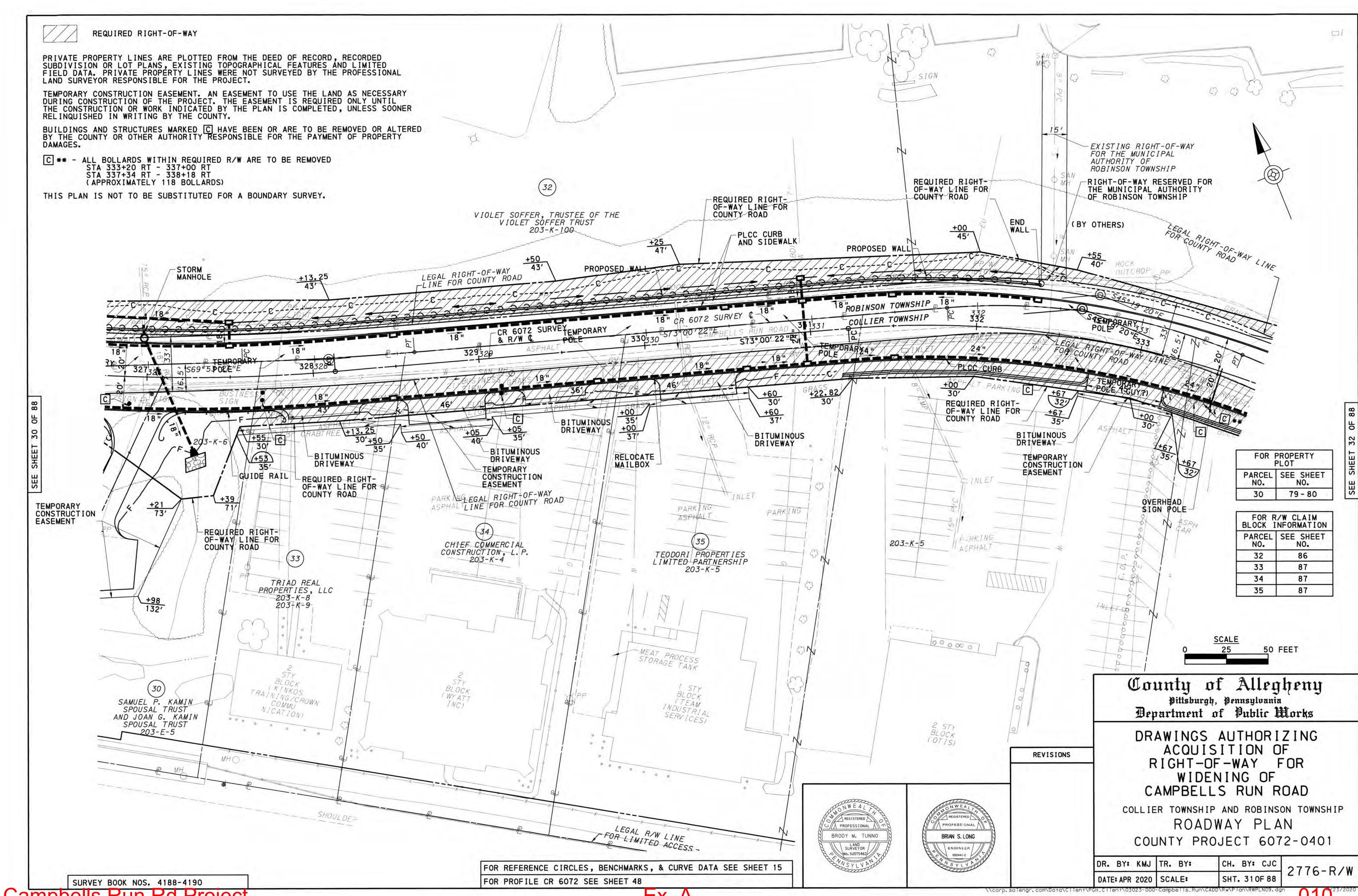












Campbells Run Rd Project

Ex. A